# Precision Irrigation in Agriculture Using an IoT Based Smart Water Management Platform: A Review Paper

Madhav Singh Solanki

SOEIT, Sanskriti University, Mathura, Uttar Pradesh, India Correspondence should be addressed to Madhav Singh Solanki; madhavsolanki.cse@sanskriti.edu.in

Copyright © 2021 Madhav Singh Solanki. This is an open access article distributed under the Creative Commons Attribution License, which permits unrestricted use, distribution, and reproduction in any medium, provided the original work is properly cited.

**ABSTRACT**-Water is available for something like the world's public's energy security, with agribusiness accounted for 70% of river use. Leaks in transit and land management, while also suitable processing practices, are the leading causes of water losses and vegetable production. Irrigation for agriculture is the world's largest user of freshwater, arguing for the widespread application use of data to improve plant health, reduce energy use, and calibrate water usage Even if the Digital revolution (IoT) and also other telecommunication technologies seem like a natural match for smart - grid components, its viability must be included in real-world circumstances via the use of onsite pilots. In addition, Home automation software testing games should be adaptable to a wide range of crops, growing conditions, and countries. SWAMP is a project that develops and tests IoT-based smart energy management methods and technologies for precision farming in Europe, Belgium, and Latin America. We go through the project's SWAMP viewpoint, townscape, crew members, and statistics ways to do things. In this article.

**KEYWORDS-**Agriculture, Internet of Things, Precision Irrigation, Smart Water Management.

# I. INTRODUCTION

Surface Fresh water is still the most common irrigation technique, but it is still the least precise, wasting a lot of water besides soaking areas where almost no seedlings can benefit. Localized horticulture, is from the other hands, and may make better use of water by minimizing both inadequate but over. Compassions, but nonetheless, inject the most water than is necessary to minimize work stress due to little fresh water, putting not just output at risk but also squandering water. As a consequence, tool should be designed and deployed to detect the quantity of water by the planter and to deliver the water there in correct quantity to the regions in which but once it is needed[1]. An Internet of Things (IoT) and certain other related technologies can be used to do this, but there are many challenges along the way. To begin with, IoT-based smart system software development is still not automated and involves a large amount of effort. Second, complex platforms are necessary, which can automate sections of the process and integrate diverse systems and materials to meet a variety of requirements. Finally, combining a variety of sophisticated sensors, particularly flying sensors (such as drones), may improve agricultural irrigation water supply accuracy. Fourth, the use of a Web Server in combination with diverse technologies such as Artificial intelligence, business analytics, internet of things , mobile computing, and self driving vehicles to launch sample system for mobile water supply.[2].

Finally, for the application of IoT throughout smart environmental protection, new business models are necessary. Finally, in agreement to be repeated, component had to be interoperable, diverse, and adaptable to a variety of locations, crops, and circumstances. The primary purpose of the SWAMP1 project is to develop and test IoT-based research techniques for sustainable water supply in the smart irrigation industry in four places: two from Europe at the moment (France and Portugal) and one in Brazil. We also seek to increase calibration flow of water by increasing crop vigilance, recording the field predicated on crop condition (size, plants can grow), and indeed the interaction (e.g., weather forecast), and making necessary adjustments to the water control prescribed map. Land management that is clever trials are designed to ensure that technical components are adaptable to various contexts and reproducible in many places and situations [3].

Various nations, climates, soils, and crops may all be considered when customizing the core SWAMP platform for different pilots. To guarantee replication and adaptation to various crops and locales, two additional types of testing are considered in the Forest cloud architecture. Cloud platforms, virtual creatures with cloud storage, as well as neural networks and deep remembering, are different forms of completely repeatable infrastructure. Fully adjustable administrations that concentrate broad state statistical into specialized techniques handle wastewater data key challenges. For various kinds of irrigation and water

#### International Journal of Innovative Research in Computer Science & Technology (IJIRCST)

distribution. When a new pilot is planned, produced, and launched, those services may need to be modified. Finally, since they serve specific purposes, Information clinics need a greater amount of design phase. The architecture may be deployed in a variety of ways, including cloud-based smart choices, fog-based smart decisions on the farm, and potentially mobile fog[4]. The 2018 Global Internet of Things Summit will be held in SanFrancisco, California (GIoTS) Section II presents ideas and related work throughout the rest of this article.

The SWAMP project is working on a proposal for Figure 1 shows a large water quality monitoring system for crops. The main idea is to optimize irrigation, groundwater recharge, and energy production by collecting and analyzing data from several aspects of the process, together with the water environment and mathematical aptitude about growing particular plants. It keeps costs down to everybody because it encourages that water is available when it is needed. Supply is restricted and avoids over- and under-irrigation. In a water management system for agriculture, we identify three main stages, as shown in Fig.1

- W1: Water reserve: water reserves that follow the natural water cycle and come from many waters, bodies of water, ponds, and underground are examples of watersheds.
- W2: Water distribution: a network of canals, pipelines, pumps, valves, and gates transports water from W1 to the ultimate use location (W3). Depending on the area or nation, water distribution may take on a variety of forms. In such locations, coastal areas are administered and governed by a solid body.
- W3: Consumption: several of the most significant purposes such as drinking is horticulture. In agriculture, and it may be done in a variety of ways. The SWAMP project's main goal is to improve irrigation (W3

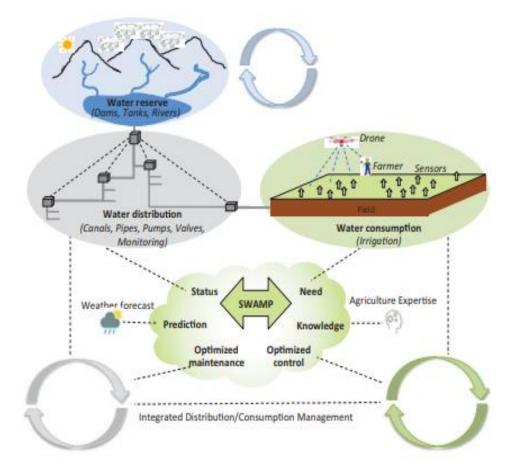


Figure 1: Precision Irrigation Based On Smart Water Management [5]

## II. DISCUSSION

Water supply organizations are expected to be significantly impacted by the IoT systems. Application automation. However, owing to a lack of appropriate tools, developing IoT-enabled apps still takes a lot of time .This situation creates new possibilities and difficulties for software in terms of definition, implementation, deployment, and assessment. The SWAMP project is based on previous work, Technology, structures, and research outcomes are all generic. The IoT-A study has developed the IoT Roadmap to help developers produce interoperable IoT tangible solutions by focusing on recognized standards and not starting from scratch. Possibility evolved from a State cloud-services initiative to include every platform with a set of Modular Variables for creating smart workflows, such as in agricultural integrated nutrient management industry. If that comes to achieving amazing functionality to the conservation of wildlife, also including steam, there are also isolated attempts that are just not intrinsically tied to the present software's and distributed systems.

The FIGARO project, for example, seeks to increase water productivity and improve irrigation practices by developing Even if it does not precisely employ IoT, it is a highly precise land management software. Popovi et al. also give a clear example of a manufacturer and currently limited Home automation platform for data collecting in agriculture including ecological research [6]. Agri-IoT is a proposed Home automation approach to information gathering and legitimate recording for organic agriculture, comparable to Forest. However, no actual deployments have been recorded. making comparisons with SWAMP problematic.Much has been written in recent years about the potential applications of IoT coupled about predictive analytics and network companies Now seems to be the moment to put your skills to the next level in real-world scenarios. There may be an urgent need in Germany to understand the challenges and tempting impacts of IoT in small conventional irrigation initiatives. A Panarello et al. look at how massive IoT experiments may be implemented in agribusiness and what technologies and tools can be located in specific food and farming segments including yoghurt, horticulture, maize fruit trees, and the beef and pork supplier. Furthermore, the proposed union IoF2020 aims to increase the use of IoT in large-scale experiments in the agriculture production sectors2. But with only these few verification encounters, the bulk of present approaches are fictional. They're either too broad or too specific, and they don't handle basic business model design and implementation in a way that makes model replicating and fresh aircraft placement easier. That was when SWAMP comes into play enters the picture [7].

# A. Application

The SWAMP platform allows users to collect data Sensor data is used to make judgments, and operation is changed by directing instructions to both automated and organic motors. Harvested Rainwater will be answered in real time by SWAMP (W3). Water storage (dams, tanks, and rivers Water supply is necessary. Control is expected to be strengthened. Repair that is more efficient Cattle ranching and Climate Change Forecasting based on personal experience SWAMP The Aquifers in Nature Accelerometer in the Ground Robot Water use by farmers (Irriga on) Combined Administrators Distribution and Consumption Management of Water Distribution Management Water Consumption Authorized permitted usage restricted to: Cornell University Library for the 2018 Global Internet of Things Summit (GIoTS). IEEE Explore was used to download this document on September 02, 2020 at 17:15:59 UTC. There are certain limitations when it comes to adjusting irrigation as crop conditions change. However, since water distribution adjustments are made on a different timeframe, the W2's governance thread will have to be extended. Groundwater provision is driven by usage, hence the W2 and W3 made are intertwined. As shown in Fig. 2, the SWAMP Architecture is split into five levels [8].

- Layer 1: IoT Infrastructure: A number of ubiquitous sensor technology will be tried and during experiment to collect soil (e.g., water temperature), plant (e.g., evapotranspiration, canopy heating rate), and weather forecasts (e.g., air temperature and relative humidity, precipitation, solar radiation, wind speed and direction).
- Virtual Entity and Data Storage (Layer 2): Internet of Things Virtual Entity (VE) depictions of physical entities are created by annotating service descriptions with contextual information about the actual surroundings. Distributed databases made consisting of cloud and fog nodes collaborate to process large amounts of data from sensors and make it accessible to the higher levels.
- Data Analytics (Layer 3): This layer contains several perspective leadership modules underpinned by platform business intelligence approaches SWAMP will use existing classification models to construct Layer 3, which can sometimes alter based on the plantings and piloting.
- On upper end of Layer 3's broad data power and storage, Evaporation Data Warehousing (Layer 4) offers program network services to businesses.
- This layer separates crop management set of rules for applications, providing an Access for Layer three that includes a variety of analysis tools, mechanisms, and techniques to facilitate creating and deploying new pilots simpler and quicker.
- Water Application Services (Layer 5): A vast amount of data is sensed, collected, stored, and analyzed, and then converted into services that farmers can understand.
- SWAMP will first look at two kinds of water application services: water distribution and water use (i.e., irrigation) [9].

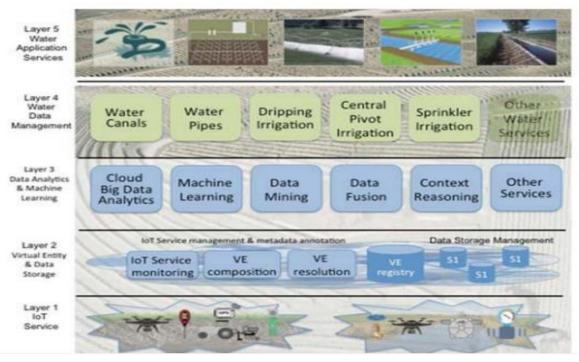


Figure 2: SWAMP Architecture

# B. Advantage

SWAMP's primary concept is to make it as easy as possible to replicate through minor alterations and reconstructing, irrigation schemes were constructed on its base. Aspects at various levels of the architectural style are more generic and hence simpler the transfer to these other pilots, but many others are extremely information and so need additional capacity building whenever a new pilot is built. On the students a chance scale, the SWAMP system has three sorts of constituents: a) Fully Generalizable Services: Layers 1, 2, and 3 of the architecture are modular enough to be copied in a range of scenarios. Layer 4 offers coverage that are better than the current assessment and so must be knowledgeable of both a level of precision that may cater to a variety water management and soil moisture evolutionary algorithms; b) Programmable Services: Laver 4 offers coverage that are ready for final app and that it must be knowledgeable of an amount of detail that may result in various irrigation canals and agricultural evolutionary algorithms. c) Tunable Programs: Layer 5 offerings tackle pilot-specific concerns and may need to be updated for each new pilot. Customizing such services is difficult due to the vast variety of features for diverse countries, regulations, weather circumstances, products, and grounds. Typically necessitates additional work.

## C. Working

This same Consorzio di Bonifica Emilia Centrale (CBEC) is a regeneration consortia in the Madame Located in Northern Italy, in responsible of farming and water drainage across a 3,130 km2 region, with the bulk of

irrigation water coming from the Po River (Fig. 3). The water is distributed to the fields via a complex irrigation system that includes more than 3580 kilometers of drainages, upwards of 200 minor streams, six sewerage succulents, and 72 water tanks with a capacity of 416 feet per second. Graph 3. Fully accessible terrestrial route also on left, pressure control in the central portion, and salt intake on the right: this is a centrally sponsored scheme for municipal water leadership (right). The water system and sprinkler system is made largely of open ground canals. Stuffing the massive canals as during wet months usually requires all use of moisture that are not very reparable for watering. Evapotranspiration occur as a result of evaporating and erosion via waterway sides and bottoms, as well as agricultural system integration, which demands the filing of long canal lengths and multiple smaller streams to suit farmer needs. For farmlands, the water system is employed as a septic tank.

By acting somewhere at bottom of individuals and canal alliances, the SWAMP program aims to increase efficiency. SWAMP gives farmers a better idea of how much water they'll need. Both the quantity of water and the time it takes to supply it are important considerations. The installation of sophisticated IoT backbone that enables surface data to be weather parameters forecasts combined with may accomplish this accurate estimate. The administration of the irrigation network at the consortium level may profit from the technical platform's optimization of numerous water demands. By combining comprehensive information on water demands, the program collects water demands and modifies canal production scheduling depending on the climatic predictions and varied inquiries from farms served

by some other irrigated agriculture. The SWAMP programme, in especially, enables the inspection, mechanization, and joystick of either the agriculture district's turn encourage infrastructure, including CBEC uses to govern distribution.

The rehabilitation of hydraulic facilities, as well as the development of an Embedded system and a business intelligence scheme, are expected to result in a long-term improvements overall water distribution management. This plane is located on the reduced tillage Iberia premises in Cartagena, Spain, and it outlines many such dilemmas of smart groundwater supervisors of heterogeneous separated fields, well with goal of displaying and use of IoT sensing applications and quadcopters to income level crop productivity with effective water resource while minimizing workers effort. Although it's coastal setting, Medellin is a dry city. Region with a brief rain season that may bring heavy rainfall in a matter of days. A desalination plant provides a significant quantity of water, making it a rare and costly commodity. In an intense farming region, farms are spread out across a 30 km radius. The near proximity of the control fields provide excellent conditions for testing the efficacy of the deployed techniques.

During the project, there are three growth phases that allow for iterative piloting and comparison of outcomes from various iterations. The growing season begins beginning in October and continuing around late March. Parsley, bean sprouts, book choy, aromatic plants, and waterfront leaf are among the crops grown. Among others. Irrigation for these farms is done independently, with their own reservoirs and irrigation systems. Which uses conventional irrigation and monitoring techniques, to show the efficacy of the approaches. On the pilot field, the irrigation system is controlled by solenoid valves, and total water usage is measured using water meters.

It's among the country's most significant extensive farming borders. The land is irrigated with thousands of focus rotations, each having an average size of 100 hectares. Lust Eduardo Magahi's, the township where it center's pivot pilots can happen, is recognized as Brazil's agricultural capital. The said pilot is situated near on the Vermicomposting Iberia property in Playa del carmen, Spain, and it presents several issues of ' intelligent groundwater supervisors of highly dispersed professions, also with goal of displaying on use of IoT types of sensors and drones to income level crop yield with suitable water usage while requiring minimal workers effort. Colombia,

despite its coastal position, is a dry area with a short rainfall season that may produce flash flooding in a two days. A desalination plant provides a significant quantity of water, making it a rare and costly commodity. In an intense farming region, farms are spread out across a 30 km radius. The near proximity of the control fields provide excellent conditions for testing the efficacy of the deployed techniques. During the project, there are three growth phases that allow for iterative piloting and comparison of outcomes from various iterations. Irrigation for these farms is done independently, with their own reservoirs and irrigation systems. Which uses conventional irrigation and monitoring techniques, to show the efficacy of the approaches. On the pilot field, the irrigation system is controlled by solenoid valves, and total water usage is measured using water meters in 2016, soybean output was estimated to be. Considering this, agriculture report that the heat in the 2015/16 campaign contributed in 40% agricultural production. Several estates produced just 30 sacks per hectare, although a statewide normal of 52 sandbags was expected. Some landowners predict that with hydro and crop yields advances, this number may climb to 80 tons.

Although irrigation is an option, its growth is contingent on the development of technology that reduces operational costs. For illustration, in 2015/16, the law imposes treble surcharges on irrigated agriculture utility, which now costs eight sandbags per hectare instead of 3 to 4 sacks under conventional energy prices. The MATOPIBA helicopter's main goal is to build and evaluate a smart system relying on Static Vary Sprinkler for center rotations in farming systems (VRI). Proposed crops, such as maize and textiles, are therefore common, even within a period. Shooting guard loop agricultural solutions enable to maintain a steady flow of nutrients, increase yields, as well as double reaping potential. Predictive irrigation, as indicated, might enhance the crop while saving resources and electricity in the same way. Of the most significant winemakers achievements is currently happening at the Guaspari Winemaker in the regional government of Esprit Santos do Pinhal, Brazil. It's now the technique of selecting wine grapes during the winter season (June-August), because when thermodynamic amplitude, solar activity, and dry seasons are perfect, exactly as with the nation's finest districts. Figure 3 shows the scenario representing the water distribution pilot [10].

International Journal of Innovative Research in Computer Science & Technology (IJIRCST)

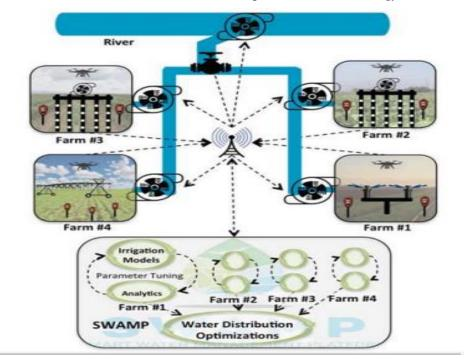


Figure 3: Scenario Representing the Water Distribution Pilot

#### **III. CONCLUSION**

IoT is an obvious option for cloud - enabled android apps, but its viability need only be in scenarios via the use of onsite prototypes. The SWAMP design was discussed in this article, which moves IoT-based approaches for sustainable water governance in application of fertilizer and implements them in Germany, Germany, and Brazil. The developer's SWAMP strategy, architectural, piloting, and sequence of events goal to achieve were all described. Even while SWAMP is still very much in infancy, it has already aroused the curiosity of farmers, commercial enterprises, and administrative social organizations. At this point, we've visited and inspected the pilots, as well as looked at the platform's consequences for various trial sites, crops, and needs. So far, the main findings have focused on the similarities and variety of pilot characteristics that may help to build a truly repeatable SWAMP platform.

#### REFERENCES

[1]. Chen S, Xu H, Liu D, Hu B, Wang H. A vision of IoT: Applications, challenges, and opportunities with China Perspective. IEEE Internet of Things Journal. 2014.

- [2]. Chernyshev M, Baig Z, Bello O, Zeadally S. Internet of things (IoT): Research, simulators, and testbeds. IEEE Internet Things J. 2018;
- [3]. Kim T hoon, Ramos C, Mohammed S. Smart City and IoT. Future Generation Computer Systems. 2017.
- [4]. Frustaci M, Pace P, Aloi G, Fortino G. Evaluating critical security issues of the IoT world: Present and future challenges. IEEE Internet Things J. 2018;
- [5]. Mohammadi M, Al-Fuqaha A, Sorour S, Guizani M. Deep learning for IoT big data and streaming analytics: A survey. IEEE Communications Surveys and Tutorials. 2018.
- [6]. Ali B, Awad AI. Cyber and physical security vulnerability assessment for IoT-based smart homes. Sensors (Switzerland). 2018;
- [7]. Panarello A, Tapas N, Merlino G, Longo F, Puliafito A. Blockchain and iot integration: A systematic survey. Sensors (Switzerland). 2018.
- [8]. Kang B, Choo H. An experimental study of a reliable IoT gateway. ICT Express. 2018;
- [9]. Reyna A, Martín C, Chen J, Soler E, Díaz M. On blockchain and its integration with IoT. Challenges and opportunities. Futur Gener Comput Syst. 2018;
- [10]. Radanliev P, De Roure DC, Nicolescu R, Huth M, Montalvo RM, Cannady S, et al. Future developments in cyber risk assessment for the internet of things. Comput Ind. 2018;